

1. Schweizer Finale

21. November 2015

Multimedia Test Questions Booklet

- Do NOT open the booklet before instructed to do so by a supervisor.
- Write your answer on the separate **Answer Sheet**.
- Only the answer sheet will be marked.
- Give only ONE answer to each question.

The name of the landform in this photograph is:

- a) V-shaped valley
- b) Glacial trough
- c) Canyon
- d) Gorge




What type of weathering is illustrated in this photograph:

- a) Frost weathering
- b) Chemical weathering
- c) Thermal stress weathering
- d) Biological weathering



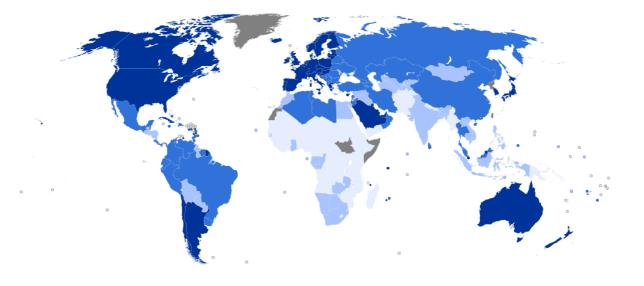
Which landform (photographs A, B, C, D) originates from a volcanic process?

- a) Photograph A
- b) Photograph B
- c) Photograph C
- d) Photograph D



This map from the year 2013 illustrates:

- a) Deforestation
- b) Population density
- c) Human development
- d) Precipitation



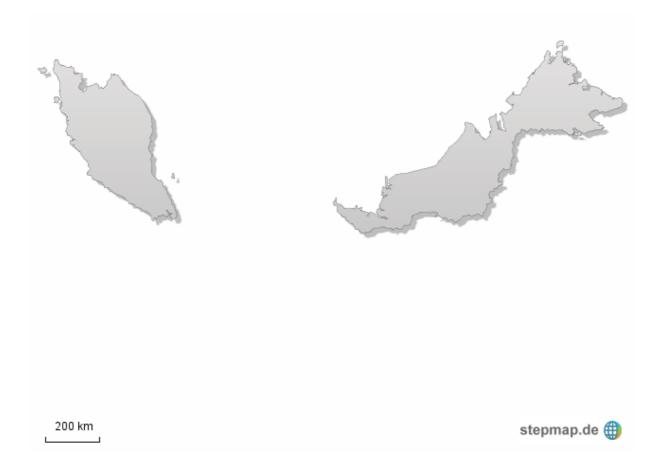
Compare the Google Earth map (above) to the photograph (below). Into which direction does the photograph point?

- a) North-west
- b) North-east
- c) South-east
- d) South-west



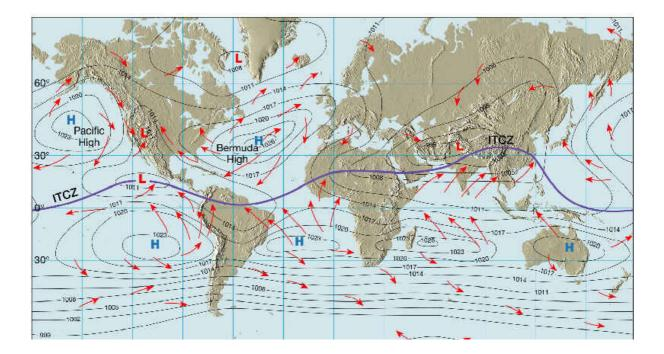
This contour map belongs to:

- a) Indonesia
- b) Malaysia
- c) Japan
- d) Philippines



The map shows the average surface pressure and associated global circulation for:

- a) January
- b) October
- c) April
- d) July



The satellite images show the Aral Sea at different times. Which country is NOT a basin country of the Aral Sea:

- a) Kazakhstan
- b) Pakistan
- c) Tajikistan
- d) Afghanistan



July - September, 1989

August 12, 2003

This photograph shows:

- a) A cinder cone volcano
- b) A caldera of a volcano
- c) A shield volcano
- d) A maar crater

