

2nd Swiss Finals

26 November 2016

Multimedia Test

Questions Booklet

- Do NOT open the booklet before instructed to do so by a supervisor.
- Write your answer on the separate **Answer Sheet**.
- Only the answer sheet will be marked.
- Give only ONE answer to each question.

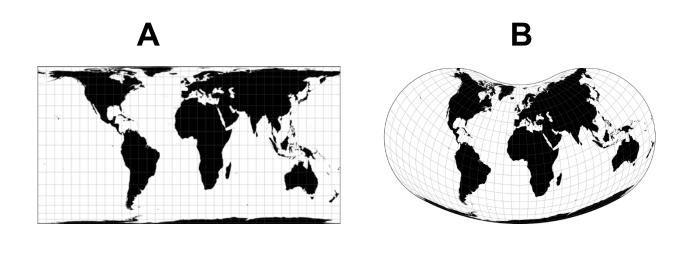
Which town is shown on the satellite image?

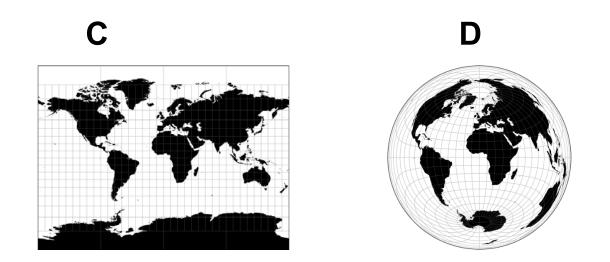
- a) New Yorkb) Londonc) Tokyod) Vancouver



Which map is not equal area?

- a) A b) B c) C d) D





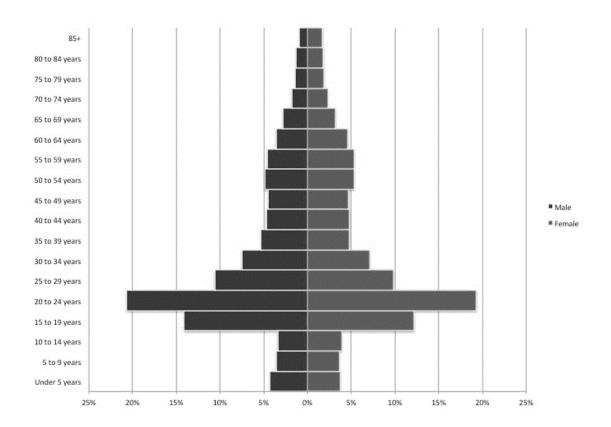
What kind of coastal landform is shown on the image?

- a) rias coastlineb) fjordc) lagoond) estuary



This age pyramid is a typical result of:

- a) high birth rateb) high death ratec) immigrationd) emigration



This rock formation is formed by which erosion?

- a) windb) glacierc) waterd) temperature



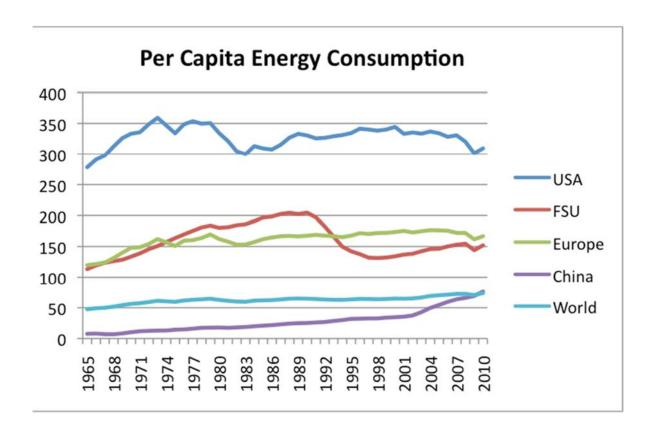
The lines in the rock are formed by:

- a) windb) glacierc) waterd) rock formations




Which of the following statements is true?

- a) China has the largest per capita energy consumption.
- b) China and the USA have both approximatly the same total energy consumption.
- c) China and the USA have both approximatly the same per capita energy consumption.
- d) The per capita energy consumption of the world is decreasing.



The glacier tongue shown on the picture is characteristic for:

- a)
- a glacial advance a glacial stagnation a glacial retreat an ice avalanche b)
- c) d)



The following map of Africa shows the distribution of:

- a) coffee cultivation
- b) corn cultivation
- c) cocoa cultivation
- d) rice cultivation




Which order is correct?

Glacial trough - Gorge - Canyon - V-shaped Valley

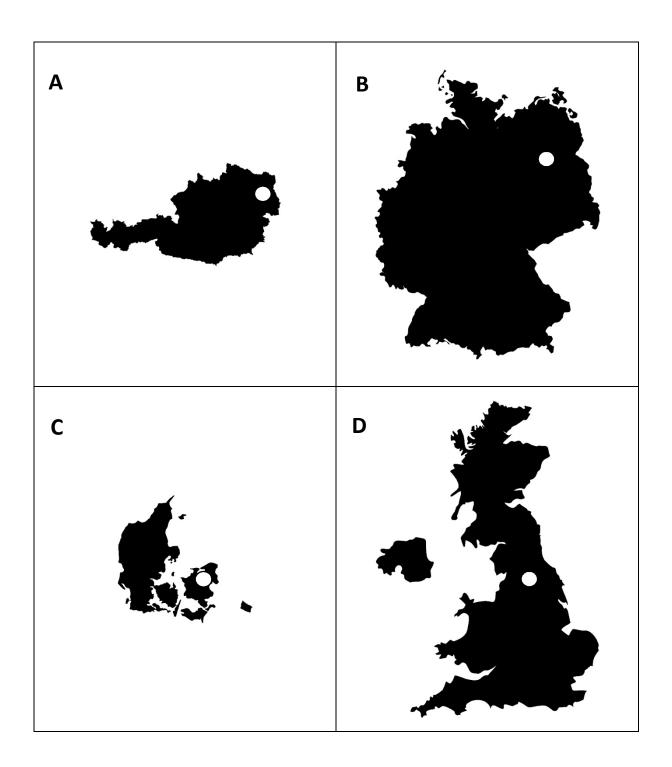
- a) A-D-B-C
- b) B-A-D-C c) B-D-C-A
- d) A-C-B-D





Which capital city is marked on a wrong place? (The images are true to scale)

- a) A
- b) B c) C d) D



Which statement represents the advertising best?

Due to globalisation, big companies...

- a) ... decrease their local product adjustments.
- b) ... decrease their stores in the world.
- c) ... are all over the world.
- d) ... are all over the world, but often with local product adjustments.



Which natural hazard is prevented by the infrastructure shown on the image?

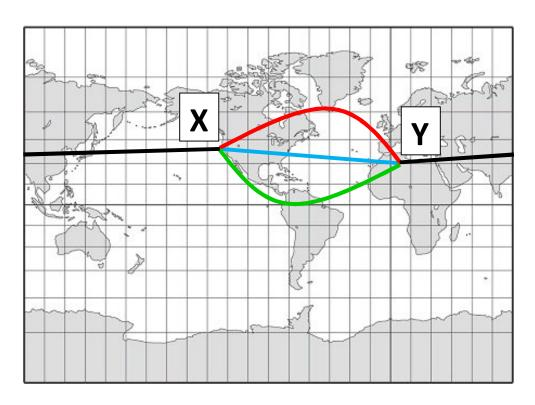
- a) rockfall
- b) mudslide
- c) avalanche
- d) windstorm



Which is the shortest distance from X to Y in reality?

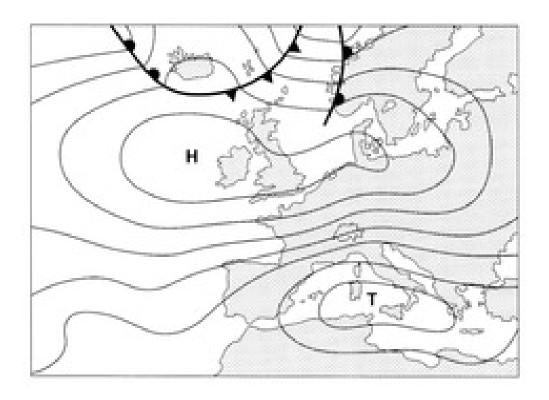






What kind of wind do you expect in Switzerland?

- a) dry easterly windb) wet easterly windc) dry westerly windd) wet westerly wind



What kind of urban development is shown on the picture?

- a) sustainable housingb) reurbanisationc) spatial consolidationd) urban sprawl



This flag represents:

- a) Irland b) Thailand c) Malaysia d) India



The women on the picture are carrying:

- a) oil b) water c) rice d) milk



Which natural hazard destroyed the houses?

- a) tornadob) tsunamic) hurricaned) earthquake



Which touristic hot spot is shown on the picture?

- a) Las Vegasb) Hollywoodc) San Franciscod) Miami Beach

